ORDINANCE NO. 19-04

AN ORDINANCE CONSENTING TO AND AUTHORIZING: THE NAME CHANGE OF THE MIROMAR LAKES SOUTH COMMUNITY DEVELOPMENT DISTRICT TO THE UNIVERSITY VILLAGE COMMUNITY DEVELOPMENT DISTRICT AND THE MODIFICATION OF BOUNDARIES OF THE DISTRICT AS SET FORTH IN FLORIDA STATUTES §190.046; PROVIDING FOR ORDINANCE AUTHORITY; PERTAINING TO MODIFICATIONS THAT MAY ARISE FROM CONSIDERATION AT PUBLIC HEARING; PROVIDING FOR CONFLICT, SEVERABILITY AND AN EFFECTIVE DATE.

WHEREAS, the Miromar Lakes South Community Development District (the "District") was established in accordance with Florida Statutes §190.005(2) resulting in Lee County Ordinance No. 10-42 being adopted by the Lee County Board of County Commissioners on October 26, 2010;

WHEREAS, the District has petitioned the Lee County Board of County Commissioners for authorization to change the name of the District and modify its boundaries pursuant to Florida Statutes §190.046;

WHEREAS, an established community development district may change its name and modify its boundaries only after the Lee County Board of County Commissioners consent to and authorize such action;

WHEREAS, the District specifically requests permission to change its name to the University Village Community Development District;

WHEREAS, the District specifically requests permission to remove the lands set forth in attached Exhibit "A" from the District, resulting in the new District boundary as set forth in attached Exhibit "B";

WHEREAS, staff review of the request to change the name and modify the boundaries of the District and all related information indicates there is no rational basis to refuse the requests set forth in the District's petition; and

WHEREAS, the requested modifications to the District is not inconsistent and will always be subject to the Lee County Comprehensive Land Use Plan and all related land development regulations and are activities of the District.

NOW, THEREFORE, BE IT ORDAINED BY THE BOARD OF COUNTY COMMISSIONERS OF LEE COUNTY, FLORIDA:

SECTION ONE: ORDINANCE AUTHORITY

This ordinance is adopted in accordance with Florida Statutes Chapter 190 and other applicable provisions of law governing County Ordinances.

SECTION TWO: AUTHORIZATION TO CHANGE DISTRICT NAME

The Lee County Board of County Commissioners consent to and authorize changing the name of the District.

Specifically, the District name is to be changed to the University Village Community Development District.

SECTION THREE: AUTHORIZATION TO MODIFY DISTRICT BOUNDARIES

The Lee County Board of County Commissioners consent to and authorize modification of the District boundaries as set forth in Florida Statutes §190.046.

Specifically, the District boundaries are to be modified as follows:

- 1. The lands described in attached Exhibit "A," comprising of approximately 200.3 acres, are removed from the District.
- The resulting new 282.8-acre District boundary is described in attached Exhibit "B."

SECTION FOUR: STATUTORY PROVISIONS GOVERNING THE DISTRICT

The District will continue to be governed by the provisions of Florida Statutes, Chapter 190.

SECTION FIVE: MODIFICATION

It is the intent of the Board of County Commissioners that the provisions of this Ordinance may be modified as a result of consideration that may arise during Public Hearing(s). Such modifications shall be incorporated into the final version.

SECTION SIX: CONFLICT AND SEVERABILITY

In the event this Ordinance conflicts with any other Lee County ordinance or other applicable law, the more restrictive will apply. If any phase or portion of this Ordinance is held invalid or unconstitutional by any court of competent jurisdiction, such portion will be deemed a separate, distinct and independent provision and such holding will not affect the validity of the remaining portion.

SECTION SEVEN: EFFECTIVE DATE

This Ordinance becomes effective upon filing with the Office of the Secretary of the Florida Department of State.

Commissioner Manning made a motion to adopt the foregoing ordinance, seconded by Commissioner Mann. The vote was as follows:

John Manning

Aye

Cecil Pendergrass

Absent

Larry Kiker

Absent

Brian Hamman

Aye

Frank Mann

Aye

DULY PASSED AND ADOPTED THIS 2ND DAY OF APRIL, 2019.

ATTEST:

LINDA DOGGETT, CLERK

BOARD OF COUNTY COMMISSIONERS

OF LEE COUNTY, FLORIDA

Deputy Clerk

BY:

For Larry Kiker, Chair

APPROVED AS TO FORM FOR THE RELIANCE OF LEE COUNTY ONLY:

Office of County Attorney

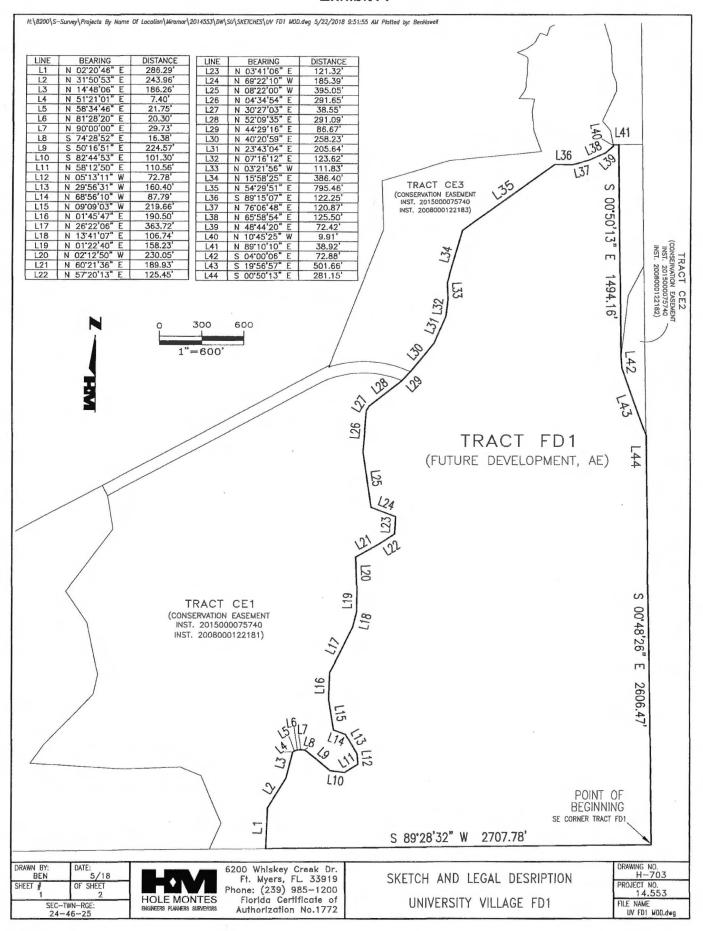
Exhibit A:

Acreage removed from the District

Exhibit B:

The new District boundary

Exhibit A



LEGAL DESCRIPTION

A PARCEL OF LAND BEING A PORTION OF TRACT FD1, UNIVERSITY VILLAGE ACCORDING TO THE PLAT AS RECORDED AS INSTRUMENT NUMBER 2017000253716 OF THE PUBLIC RECORDS OF LEE COUNTY, FLORIDA, BEING MORE PARTICULARLY DESCRIBED AS FOLLOWS:

BEGINNING AT THE CORNER SOUTHEAST OF TRACT FD1, UNIVERSITY VILLAGE ACCORDING TO THE PLAT AS RECORDED AS INSTRUMENT NUMBER 2017000253716 OF THE PUBLIC RECORDS OF LEE COUNTY, FLORIDA: THENCE RUN S89'28'32"W FOR A DISTANCE OF 2707.78 FEET; THENCE RUN NO2'20'46"E FOR A DISTANCE OF 286.29 FEET; THENCE RUN N31°50'53"E FOR A DISTANCE OF 243.96 FEET; THENCE RUN N14°48'06"E FOR A DISTANCE OF 186.26 FEET; THENCE RUN N51°21'01"E FOR A DISTANCE OF 7.40 FEET; THENCE RUN N58'34'46"E FOR A DISTANCE OF 21.75 FEET; THENCE RUN N81'28'20"E FOR A DISTANCE OF 20.30 FEET; THENCE RUN N90°00'00"E FOR A DISTANCE OF 29.73 FEET; THENCE RUN S74°28'52"E FOR A DISTANCE OF 16.38 FEET; THENCE RUN S50°16'51"E FOR A DISTANCE OF 224.57 FEET; THENCE RUN S82°44'53"E FOR A DISTANCE OF 101.30 FEET; THENCE RUN N58'12'50"E FOR A DISTANCE OF 110.56 FEET; THENCE RUN NO5'13'11"W FOR A DISTANCE OF 72.78 FEET; THENCE RUN N29'56'31"W FOR A DISTANCE OF 160.40 FEET; THENCE RUN N68°56'10"W FOR A DISTANCE OF 87.79 FEET; THENCE RUN N09°09'03"W FOR A DISTANCE OF 219.66 FEET; THENCE RUN NO1'45'47"E FOR A DISTANCE OF 190.50 FEET; THENCE RUN N26'22'06"E FOR A DISTANCE OF 363.72 FEET; THENCE RUN N13'41'07"E FOR A DISTANCE OF 106.74 FEET; THENCE RUN NO1"22"40"E FOR A DISTANCE OF 158.23 FEET; THENCE RUN NO2"12"50"W FOR A DISTANCE OF 230.05 FEET; THENCE RUN N60'21'36"E FOR A DISTANCE OF 189.93 FEET; THENCE RUN N57'20'13"E FOR A DISTANCE OF 125.45 FEET; THENCE RUN NO3'41'06"E FOR A DISTANCE OF 121.32 FEET; THENCE RUN N69'22'10"W FOR A DISTANCE OF 185.39 FEET; THENCE RUN NO8'22'00"W FOR A DISTANCE OF 395.05 FEET; THENCE RUN NO4'34'54"E FOR A DISTANCE OF 291.65 FEET; THENCE RUN N30'27'03"E FOR A DISTANCE OF 38.55 FEET; THENCE RUN N52'09'35"E FOR A DISTANCE OF 291.09 FEET; THENCE RUN N44'29'16"E FOR A DISTANCE OF 86.67 FEET; THENCE RUN N40°20'59"E FOR A DISTANCE OF 258.23 FEET; THENCE RUN N23°43'04"E FOR A DISTANCE OF 205.64 FEET; THENCE RUN NO7'16'12"E FOR A DISTANCE OF 123.62 FEET; THENCE RUN NO3'21'56"W FOR A DISTANCE OF 111.83 FEET; THENCE RUN N15'58'25"E FOR A DISTANCE OF 386.40 FEET; THENCE RUN N54'29'51"E FOR A DISTANCE OF 795.46 FEET; THENCE RUN S89'15'07"E FOR A DISTANCE OF 122.25 FEET; THENCE RUN N76'06'48"E FOR A DISTANCE OF 120.87 FEET; THENCE RUN N65'58'54"E FOR A DISTANCE OF 125.50 FEET; THENCE RUN N48'44'20"E FOR A DISTANCE OF 72.42 FEET; THENCE RUN N10°45'25"W FOR A DISTANCE OF 9.91 FEET; THENCE RUN N89°10'10"E FOR A DISTANCE OF 38.92 FEET; THENCE RUN SO0°50'13"E FOR A DISTANCE OF 1494.16 FEET; THENCE RUN SO4°00'06"E FOR A DISTANCE OF 72.88 FEET; THENCE RUN S19'56'57"E FOR A DISTANCE OF 501.66 FEET; THENCE RUN S00'50'13"E FOR A DISTANCE OF 281.15 FEET; THENCE RUN SOO'48'26"E FOR A DISTANCE OF 2606.47 FEET, TO THE POINT OF BEGINNING OF THE PARCEL HEREIN DESCRIBED. CONTAINING 8,723,154.15 SQUARE FEET OR 200.3 ACRES, MORE OR LESS. MANNE

HOLE MONTES, INC. CERTIFICATE OF AUTHORIZATION NUMBER LB 1772

B JOHN HILTON STATE OF FLORIDA

Digitally signed by John-Hilton DN: cn=John Hilton, o=Hole Montes, ou=Survey Department; email=johnhilton@ hmeng.com, c=US Date: 2018.05.22 10:17:41-04'00'

DRAWN BY:
BEN 5/18

SHEET # OF SHEET
2

SEC-TWN-RGE:

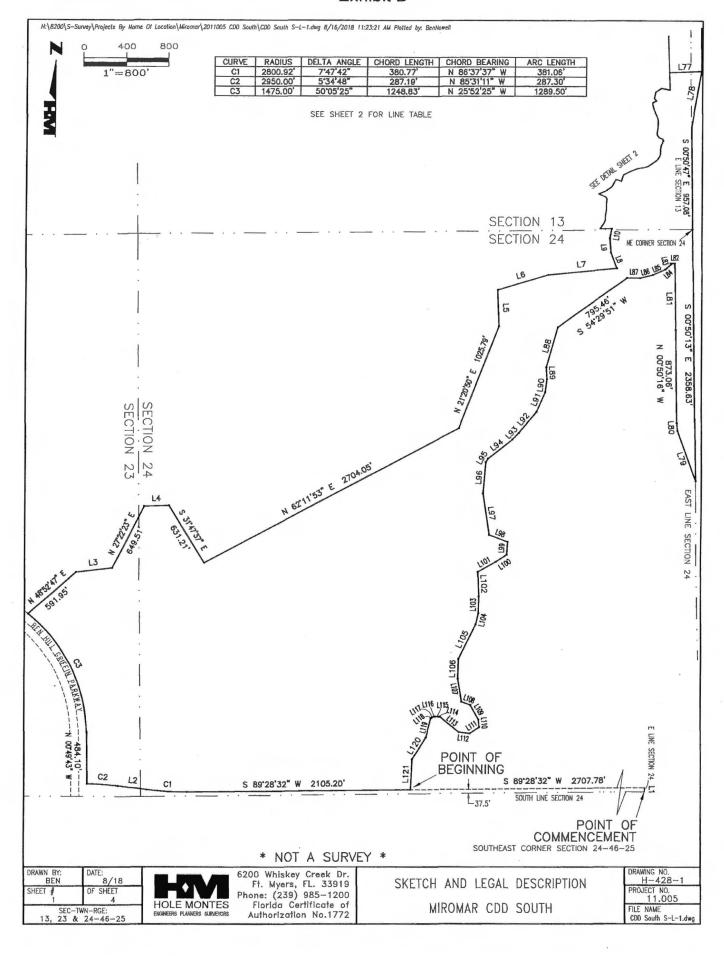
HOLE MONTES
BNOMERS PLANNERS SURVEYORS

6200 Whiskey Creek Dr. Ft. Myers, FL. 33919 Phone: (239) 985-1200 Florida Certificate of Authorization No.1772

SKETCH AND LEGAL DESRIPTION
UNIVERSITY VILLAGE FD1

PROJECT NO.
14.553
FILE NAME
UV FD1 MOD.dwg

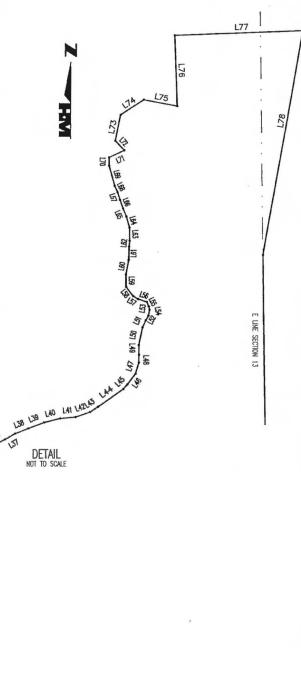
Exhibit B



H:\8200\S-Survey\Projects By Name Of Localion\Aliramar\2011005 CD0 South\CD0 South S-L-1.dwg 8/16/2018 11:23:21 AM Plotted by: BenNowell

LINE	BEARING	DISTANCE
L1	N 00'48'26" W	37.50
L2 L3	N 82'43'46" W N 83'15'50" E	275.20° 340.40°
L4	N 8817'12" E	233.73
L5	N 0273'31" W	339.05
L6	N 73'40'08" E	497.73
L7 L8	N 84*27'10" E N 2019'20" W	648.96' 155.37'
L9	N 04'47'10" W	137.24
L10	N 10'20'25" E	89.58
L11	N 88'40'48" W	108.51
L12	N 35'22'24" E	61.49'
L13	N 2410'35" E N 16'58'33" E	16.58' 22.30'
L15	N 01"25"10" W	17,20'
L16	N 02'00'52" E	22.73
L17	N 10'34'22" E N 08'31'29" E	27.69'
L18 L19	N 08'31'29" E N 04'17'29" W	27.56' 27.54'
L20	N 03'50'00" E	32.88
L21 .	N 05"6"54" E	34.74
L22	N 14'36'53" W	12.71
L23	N 49'59'45" W N 67'08'11" W	15.95'
L24 L25	N 67'08'11" W N 67'33'34" E	67.75 ' 68.16'
L26	N 57'34'58" E	15.64'
L27	N 53'45'20" E	13.61'
L28	N 58'32'02" E	11.22'
L29 L30	N 54'40'50" E N 49'36'55" E	13.85' 19.09'
L31	N 3717'03" E	14.40'
L32	N 25'04'13" E	22.74
L33	N 30'25'33" E	40.77
L34	S 70'47'07" E	50.50
L35	N 19'32'42" E N 62'41'55" E	63.26'
L36 L37	N 62'41'55" E N 60'03'38" E	33.33' 27.79'
L38	N 68'56'32" E	33.67
L39	N 69'27'09" E	39.32
L40	N 76'09'54" E	38.69'
L41	N 84'37'56" E N 71'01'39" E	35.30'
L42 L43	N 71"01'39" E N 56"16'09" E	36.05° 22.32°
L44	N 54'45'23" E	72.52
L45	N 43'40'48" E	14.33'
L46	N 36*37'28" E	31.97
L47 L48	N 1615'53" E N 0014'32" W	27.07° 18.58'
L49	N 01'01'18" W	22.80'
L50	N 11'30'29" E	41.66
L51	N 25'25'32" E	18.52'
L52	N 29"3"14" E	12.77
L53 L54	N 09'42'26" E N 10'10'17" W	13.86' 8.24'
L55	N 25'29'33" W	11.70'
L56	N 71°45'42" W	21.85'
L57	N 59°03'27" W	13.21
L58	N 37*04'03" W N 00*38'43" W	27.24'
L59 L60	N 00'38'43" W N 10'12'59" E	28.85' 35.02'
L61	N 01'52'01" E	31,20'
L62	N 05'34'22" E	13.39'
L63	N 01'01'36" W	30.61
L64 L65	N 15'40'00" W N 22'54'25" W	27.26' 20.46'
L66	N 2019'15" W	21,36'
L67	N 17'17'45" W	18.27
L68	N 25'34'23" W	16.79
L69 L70	N 15'41'23" W N 00'29'10" W	49.27' 19.63'
L71	N 65'22'51" E	39.53
L72	N 43'47'29" W	31.43'
L73	N 11'37'49" E	61.39' 65.40'
L74 L75	N 56'32'16" E S 79"3'23" E	65.40
L/5 L76	S 79"3'23" E N 02"10'07" W	80.22' 165.47'
L77	N 87'49'53" E	301.29
L78	S 09'57'20" W	533.59'
L79	N 19'56'57" W	501.65
L80	N 04'00'04" W	72.88

LINE	BEARING	DISTANCE
L81	N 00°50'10" W	621.10
L82	S 89"10"10" W	38.92
L83	S 10'45'25" E	9.91'
L84	S 48'44'20" W	72.42
L85	S 65'58'54" W	125.50
L86	S 76'06'48" W	120.87
L87	N 8945'07" W	122.25'
L88	S 15'58'25" W	386.40'
L89	S 03'21'56" E	111.83
L90	S 07"16"12" W	123.62
L91	S 23'43'04" W	205.64
L92	S 40'20'59" W	258.23
L93	S 44"29'16" W	86.67'
L94	S 52'09'35" W	291.09
L95	S 30'27'03" W	38.55
L96	S 04'34'54" W	291.65
L97	S 08"22"00" E	395.05
L98	S 69'22'10" E	185.39
L99	S 03'41'06" W	121.32
L100	S 57'20'13" W	125,45
L101	S 60'21'36" W	189.93
L102	S 0212'50" E	230.05
L103	S 01'22'40" W	158.23
L104	S 13'41'07" W	106.74
L105	S 25'22'06" W	363.72
L106	S 01'45'47" W	190.50
L107	S 09'09'03" E	219.66
L108	S 68'56'10" E	87.79
L109	S 29'56'31" E	160.40
L110	S 0513'11" E	72.78
L111	S 5812'50" W	110.56
L112	N B2'44'53" W	101.30'
L113	N 5076'51" W	224.57
L114	N 74"28"52" W	16.38'
L115	N 90'00'00" W	29.73'
L116	S 81"28'20" W	20.30'
L117	S 58'34'46" W	21.75
L118	S 51'21'01" W	7.40'
L119	S 14'48'06" W	186,26'
L120	S 31'50'53" W	243.96
L121	S 02'20'46" W	286.29



* NOT A SURVEY *

	DRAWN BY: BEN	DATE: 8/18
	SHEET # 2	OF SHEET 4
	SEC-TWN-RGE: 13, 23 & 24-46-25	



6200 Whiskey Creek Dr. Ft. Myers, FL. 33919 Phone: (239) 985-1200 Florida Certificate of Authorization No.1772

SKETCH AND LEGAL DESCRIPTION
MIROMAR CDD SOUTH

DRAWING NO. H-428-1				
PROJECT NO.				
11.005				
FILE NAME				
CDD South S-1-1 dwg				

LEGAL DESCRIPTION

A PARCEL OF LAND LOCATED IN SECTIONS 13, 23, AND 24, TOWNSHIP 46 SOUTH, RANGE 25 EAST, AND SECTION 18, TOWNSHIP 46 SOUTH, RANGE 26 EAST, LEE COUNTY, FLORIDA, BEING MORE PARTICULARLY DESCRIBED AS FOLLOWS:

COMMENCE AT THE SOUTHEAST CORNER OF SECTION 24, TOWNSHIP 46 SOUTH, RANGE 25 EAST, LEE COUNTY, FLORIDA; THENCE RUN NOO'48'26"W ALONG THE EAST LINE OF THE SOUTHEAST ONE-QUARTER OF SAID SECTION 24. FOR A DISTANCE OF 37.50 FEET TO A POINT 37.50 FEET AS MEASURED AT RIGHT ANGLES TO THE SOUTH LINE OF SAID SECTION 24; THENCE RUN S89"28"32"W, PARALLEL WITH THE SOUTH LINE OF SAID SECTION 24, FOR A DISTANCE OF 2707.78 FEET TO THE POINT OF BEGINNING OF THE PARCEL OF LAND HEREIN DESCRIBED; THENCE CONTINUE S89'28'32"W FOR A DISTANCE OF 2105.20 FEET, TO THE BEGINNING OF A TANGENTIAL CIRCULAR CURVE; THENCE ALONG SAID CURVE TO THE RIGHT, HAVING A RADIUS OF 2800.92 FEET, THROUGH A CENTRAL ANGLE OF 07'47'42" AND BEING SUBTENDED BY A CHORD OF 380.77 FEET AT A BEARING OF N86'37'37"W, FOR AN ARC LENGTH OF 381.06 FEET; THENCE RUN N82'43'46"W FOR A DISTANCE OF 275.20 FEET, TO THE BEGINNING OF A TANGENTIAL CIRCULAR CURVE; THENCE ALONG SAID CURVE TO THE LEFT, HAVING A RADIUS OF 2950.00 FEET, THROUGH A CENTRAL ANGLE OF 05'34'48" AND BEING SUBTENDED BY A CHORD OF 287.19 FEET AT A BEARING OF N85'31'11"W, FOR AN ARC LENGTH OF 287.30 FEET; THENCE RUN N00'49'43"W FOR A DISTANCE OF 484.10 FEET, TO THE BEGINNING OF A TANGENTIAL CIRCULAR CURVE; THENCE ALONG SAID CURVE TO THE LEFT, HAVING A RADIUS OF 1475.00 FEET, THROUGH A CENTRAL ANGLE OF 50°05'25" AND BEING SUBTENDED BY A CHORD OF 1248.83 FEET AT A BEARING OF N25'52'25"W, FOR AN ARC LENGTH OF 1289.50 FEET; THENCE RUN N48'52'47"E FOR A DISTANCE OF 591.95 FEET; THENCE RUN N83'15'50"E FOR A DISTANCE OF 340.40 FEET; THENCE RUN N27'22'23"E FOR A DISTANCE OF 649.51 FEET; THENCE RUN N88'17'12"E FOR A DISTANCE OF 233.73 FEET; THENCE RUN \$31.47.37"E FOR A DISTANCE OF 631.21 FEET; THENCE RUN N62.11.53"E FOR A DISTANCE OF 2704.05 FEET; THENCE RUN N21'20'50"E FOR A DISTANCE OF 1025.79 FEET; THENCE RUN N02'13'31"W FOR A DISTANCE OF 339.05 FEET; THENCE RUN N73'40'08"E FOR A DISTANCE OF 497.73 FEET; THENCE RUN N84'27'10"E FOR A DISTANCE OF 648.96 FEET; THENCE RUN N20'19'20"W FOR A DISTANCE OF 155.37 FEET; THENCE RUN N04'47'10"W FOR A DISTANCE OF 137.24 FEET; THENCE RUN N10'20'25"E FOR A DISTANCE OF 89.58 FEET; THENCE RUN N88'40'48"W FOR A DISTANCE OF 108.51 FEET; THENCE RUN N35'22'24"E FOR A DISTANCE OF 61.49 FEET; THENCE RUN N24'10'35"E FOR A DISTANCE OF 16.58 FEET; THENCE RUN N16'58'33"E FOR A DISTANCE OF 22.30 FEET: THENCE RUN NO1*25'10"W FOR A DISTANCE OF 17.20 FEET: THENCE RUN NO2*00'52"E FOR A DISTANCE OF 22.73 FEET; THENCE RUN N10°34'22"E FOR A DISTANCE OF 27.69 FEET; THENCE RUN N08°31'29"E FOR A DISTANCE OF 27.56 FEET; THENCE RUN NO4*17'29"W FOR A DISTANCE OF 27.54 FEET; THENCE RUN NO3*50'00"E FOR A DISTANCE OF 32.88 FEET; THENCE RUN NO5'16'54"E FOR A DISTANCE OF 34.74 FEET; THENCE RUN N14'36'53"W FOR A DISTANCE OF 12.71 FEET; THENCE RUN N49'59'45"W FOR A DISTANCE OF 15.95 FEET; THENCE RUN N67'08'11"W FOR A DISTANCE OF 67.75 FEET; THENCE RUN N67'33'34"E FOR A DISTANCE OF 68.16 FEET; THENCE RUN N57'34'58"E FOR A DISTANCE OF 15.64 FEET; THENCE RUN N53'45'20"E FOR A DISTANCE OF 13.61 FEET; THENCE RUN N58'32'02"E FOR A DISTANCE OF 11.22 FEET; THENCE RUN N54'40'50"E FOR A DISTANCE OF 13.85 FEET; THENCE RUN N49'36'55"E FOR A DISTANCE OF 19.09 FEET; THENCE RUN N37'17'03"E FOR A DISTANCE OF 14.40 FEET; THENCE RUN N25'04'13"E FOR A DISTANCE OF 22.74 FEET; THENCE RUN N30'25'33"E FOR A DISTANCE OF 40.77 FEET; THENCE RUN S70'47'07"E FOR A DISTANCE OF 50.50 FEET; THENCE RUN N19'32'42"E FOR A DISTANCE OF 63.26 FEET; THENCE RUN N62'41'55"E FOR A DISTANCE OF 33.33 FEET; THENCE RUN N60'03'38"E FOR A DISTANCE OF 27.79 FEET; THENCE RUN N68'56'32"E FOR A DISTANCE OF 33.67 FEET; THENCE RUN N69'27'09"E FOR A DISTANCE OF 39.32 FEET; THENCE RUN N76'09'54"E FOR A DISTANCE OF 38.69 FEET; THENCE RUN N84'37'56"E FOR A DISTANCE OF 35.30 FEET; THENCE RUN N71'01'39"E FOR A DISTANCE OF 36.05 FEET; THENCE RUN N56'16'09"E FOR A DISTANCE OF 22.32 FEET; THENCE RUN N54'45'23"E FOR A DISTANCE OF 72.52 FEET; THENCE RUN N43'40'48"E FOR A DISTANCE OF 14.33 FEET; THENCE RUN N36'37'28"E FOR A DISTANCE OF 31.97 FEET: THENCE RUN N16'15'53"E FOR A DISTANCE OF 27.07 FEET: THENCE RUN N00'14'32"W FOR A DISTANCE OF 18.58 FEET; THENCE RUN NO1'01'18"W FOR A DISTANCE OF 22.80 FEET; THENCE RUN N11'30'29"E

* NOT A SURVEY *

	BEN		8/18	
SHEET #		T	OF SHEET 4	
1.3.			-RGE: 4-46-25	
		- A		



CDD South S-L-1.dwg

FOR A DISTANCE OF 41.66 FEET; THENCE RUN N25'25'32"E FOR A DISTANCE OF 18.52 FEET; THENCE RUN N29'13'14"E FOR A DISTANCE OF 12.77 FEET; THENCE RUN N09'42'26"E FOR A DISTANCE OF 13.86 FEET; THENCE RUN N10"10"17"W FOR A DISTANCE OF 8.24 FEET; THENCE RUN N25"29"33"W FOR A DISTANCE OF 11.70 FEET; THENCE RUN N71°45'42"W FOR A DISTANCE OF 21.85 FEET; THENCE RUN N59'03'27"W FOR A DISTANCE OF 13.21 FEET; THENCE RUN N37'04'03"W FOR A DISTANCE OF 27.24 FEET; THENCE RUN N00'38'43"W FOR A DISTANCE OF 28.85 FEET; THENCE RUN N10'12'59"E FOR A DISTANCE OF 35.02 FEET; THENCE RUN N01'52'01"E FOR A DISTANCE OF 31.20 FEET; THENCE RUN NO5'34'22"E FOR A DISTANCE OF 13.39 FEET; THENCE RUN NO1'01'36"W FOR A DISTANCE OF 30.61 FEET; THENCE RUN N15'40'00"W FOR A DISTANCE OF 27.26 FEET; THENCE RUN N22'54'25"W FOR A DISTANCE OF 20.46 FEET; THENCE RUN N20'19'15"W FOR A DISTANCE OF 21.36 FEET; THENCE RUN N17"17"45"W FOR A DISTANCE OF 18.27 FEET; THENCE RUN N25"34"23"W FOR A DISTANCE OF 16.79 FEET; THENCE RUN N15'41'23"W FOR A DISTANCE OF 49.27 FEET; THENCE RUN N00'29'10"W FOR A DISTANCE OF 19.63 FEET; THENCE RUN N65°22'51"E FOR A DISTANCE OF 39.53 FEET; THENCE RUN N43°47'29"W FOR A DISTANCE OF 31.43 FEET; THENCE RUN N11'37'49"E FOR A DISTANCE OF 61.39 FEET; THENCE RUN N56'32'16"E FOR A DISTANCE OF 65.40 FEET; THENCE RUN S79'13'23"E FOR A DISTANCE OF 80.22 FEET; THENCE RUN NO2'10'07"W FOR A DISTANCE OF 165.47 FEET; THENCE RUN N87*49'53"E FOR A DISTANCE OF 301.29 FEET; THENCE RUN S09*57'20"W FOR A DISTANCE OF 533.59 FEET; THENCE RUN SOO*50'47"E FOR A DISTANCE OF 957.08 FEET; THENCE RUN S00'50'13"E FOR A DISTANCE OF 2358.63 FEET; THENCE RUN N19'56'57"W FOR A DISTANCE OF 501.65 FEET; THENCE RUN NO4*00'04"W FOR A DISTANCE OF 72.88 FEET; THENCE RUN NO0*50'16"W FOR A DISTANCE OF 873.06 FEET; THENCE RUN N00'50'10"W FOR A DISTANCE OF 621.10 FEET; THENCE RUN S89'10'10"W FOR A DISTANCE OF 38.92 FEET; THENCE RUN S10°45'25"E FOR A DISTANCE OF 9.91 FEET; THENCE RUN S48°44'20"W FOR A DISTANCE OF 72.42 FEET; THENCE RUN S65'58'54"W FOR A DISTANCE OF 125.50 FEET; THENCE RUN S76'06'48"W FOR A DISTANCE OF 120.87 FEET; THENCE RUN N89'15'07"W FOR A DISTANCE OF 122.25 FEET; THENCE RUN S54'29'51"W FOR A DISTANCE OF 795.46 FEET; THENCE RUN S15'58'25"W FOR A DISTANCE OF 386.40 FEET; THENCE RUN SO3'21'56"E FOR A DISTANCE OF 111.83 FEET; THENCE RUN SO7'16'12"W FOR A DISTANCE OF 123.62 FEET; THENCE RUN \$23'43'04"W FOR A DISTANCE OF 205.64 FEET; THENCE RUN \$40'20'59"W FOR A DISTANCE OF 258.23 FEET; THENCE RUN S44'29'16"W FOR A DISTANCE OF 86.67 FEET; THENCE RUN S52'09'35"W FOR A DISTANCE OF 291.09 FEET; THENCE RUN \$30°27'03"W FOR A DISTANCE OF 38.55 FEET; THENCE RUN \$04°34'54"W FOR A DISTANCE OF 291.65 FEET; THENCE RUN SO8'22'00"E FOR A DISTANCE OF 395.05 FEET; THENCE RUN S69°22'10"E FOR A DISTANCE OF 185.39 FEET; THENCE RUN S03°41'06"W FOR A DISTANCE OF 121.32 FEET; THENCE RUN S57"20'13"W FOR A DISTANCE OF 125.45 FEET; THENCE RUN S60"21'36"W FOR A DISTANCE OF 189.93 FEET; THENCE RUN S02'12'50"E FOR A DISTANCE OF 230.05 FEET; THENCE RUN S01'22'40"W FOR A DISTANCE OF 158.23 FEET; THENCE RUN S13'41'07"W FOR A DISTANCE OF 106.74 FEET; THENCE RUN S26'22'06"W FOR A DISTANCE OF 363.72 FEET; THENCE RUN SO1°45'47"W FOR A DISTANCE OF 190.50 FEET; THENCE RUN SO9°09'03"E FOR A DISTANCE OF 219.66 FEET; THENCE RUN S68'56'10"E FOR A DISTANCE OF 87.79 FEET; THENCE RUN S29'56'31"E FOR A DISTANCE OF 160.40 FEET; THENCE RUN S05'13'11"E FOR A DISTANCE OF 72.78 FEET; THENCE RUN S58'12'50"W FOR A DISTANCE OF 110.56 FEET; THENCE RUN N82'44'53"W FOR A DISTANCE OF 101.30 FEET; THENCE RUN N50'16'51"W FOR A DISTANCE OF 224.57 FEET; THENCE RUN N74'28'52"W FOR A DISTANCE OF 16.38 FEET; THENCE RUN N90'00'00"W FOR A DISTANCE OF 29.73 FEET; THENCE RUN S81'28'20"W FOR A DISTANCE OF 20.30 FEET; THENCE RUN S58'34'46"W FOR A DISTANCE OF 21.75 FEET; THENCE RUN S51'21'01"W FOR A DISTANCE OF 7.40 FEET; THENCE RUN S14'48'06"W FOR A DISTANCE OF 186.26 FEET; THENCE RUN S31'50'53"W FOR A DISTANCE OF 243.96 FEET; THENCE RUN SO2'20'46"W FOR A DISTANCE OF 286.29 FEET, TO THE POINT OF BEGINNING OF THE PARCEL HEREIN DESCRIBED. CONTAINING 282.8 ACRES, MORE OR LESS. Digitally signed by

HOLE MONTES, INC. CERTIFICATE OF AUTHORIZATION NUMBER LB 1772

THOMAS M. MURPHY

LS5628 STATE OF FLORIDA Thomas M Murph DN: cn=Thomas M Murphy, o=Hole Montes Inc, ou, emali=tommurphy ahmeng.com, CHS

Date: 2018.08.20 * NOT A SURVEY *

DRAWN BY DATE: REN SHEET 23 & 24-46-25



6200 Whiskey Creek Dr. Ft. Myers, FL. 33919 Phone: (239) 985-1200 Florida Certificate of Authorization No.1772

SKETCH AND LEGAL DESCRIPTION MIROMAR CDD SOUTH

H-428-1 PROJECT NO. 11.005 FILE NAME

CDD South S-L-1.de

FLORIDA COUNTY ORDINANCE DATA RETRIEVAL SYSTEM CODRS CODING FORM

COUNTY: (<u>Lee</u>)	COUNTY ORDINANCE #(19-04) (e.g.,93-001)
PRIMARY KEYFIELD DESCRIPTOR: (Special Districts)
SECONDARY KEYFIELD DESCRIPTOR: (Local Government)
OTHER KEYFIELD DESCRIPTOR: (Government Agencies)
ORDINANCE DESCRIPTION: (<u>UNIVERSITY VILLA</u>) (25 characters maximum inc	
ORDINANCES AMENDED: (List below the ordinance more than two, list the most recent two.)	es that are amended by this legislation. If
AMENDMENT #1:(<u>10-42</u>); AMENDM	MENT #2:().
ORDINANCES REPEALED: (List below the ordinance	es that are repealed by this legislation.)
REPEAL #1: (<u>N/A</u>); REPEAL #3: (); REPEAL #2: (); REPEAL #4: ();	
(Others repealed: list all that apply):	
(FOR OFFICE USE ONLY): COUNTY	CODE NUMBER: (_)
 KEYFIELD 1 CODE: () KEYFIELI	D 2 CODE: ()
KEYFIELD 3 CODE: () Rev. 6/29/93	, , , , , , , , , , , , , , , , , , , ,



FLORIDA DEPARTMENT OF STATE

RON DESANTIS
Governor

LAUREL M. LEESecretary of State

April 3, 2019

Honorable Linda Doggett Clerk of the Circuit Courts Lee County Post Office Box 2469 Fort Myers, Florida 33902-2469

Attention: Missy Flint

Dear Ms. Doggett:

Pursuant to the provisions of Section 125.66, Florida Statutes, this will acknowledge receipt of your electronic copy of Ordinance No. 19-04, which was filed in this office on April 3, 2019.

Sincerely,

Ernest L. Reddick Program Administrator

ELR/lb